EAST RENFREWSHIRE COUNCIL

LOCAL REVIEW BODY

9 June 2021

Report by Deputy Chief Executive

REVIEW OF CASE - REVIEW/2021/05

INSTALLATION OF DORMER WINDOWS AT THE FRONT, SIDES AND REAR AT 24 LAGGAN ROAD, NEWTON MEARNS, EAST RENFREWSHIRE, G77 6LS.

PURPOSE OF REPORT

1. The purpose of the report is to present the information currently available to allow a review of the decision taken by officers, in terms of the Scheme of Delegation made in terms of Section 43A of the Town and Country Planning (Scotland) Act 1997 as amended by the Planning etc (Scotland) Act 2006 in respect of the application detailed below.

DETAILS OF APPLICATION

2. Application type: Full Planning Permission (Ref No:- 2021/0024/TP).

Applicant: Mr J Stevenson

Proposal: Installation of dormer windows at the front, sides and rear

Location: 24 Laggan Road, Newton Mearns, East Renfrewshire, G77 6LS.

Council Area/Ward: Newton Mearns North And Neilston (Ward 2).

REASON FOR REQUESTING REVIEW

3. The applicant has requested a review on the grounds that the Council's Appointed Officer refused the application.

RECOMMENDATIONS

- 4. The Local Review Body is asked to:-
 - (a) consider whether it has sufficient information to allow it to proceed to determine the review without further procedure and, if so, that:-
 - (i) it proceeds to determine whether the decision taken in respect of the application under review should be upheld, reversed or varied; and
 - (ii) in the event that the decision is reversed or varied, the reasons and the detailed conditions to be attached to the decision letter are agreed; or
 - (b) that in the event that further procedure is required to allow it to determine the review, consider:-

- what further information is required, which parties are to be asked to provide the information and the date by which this is to be provided; and/or;
- (ii) what procedure or combination of procedures are to be followed in determining the review.

BACKGROUND

- 5. At the meeting of the Council on 29 April 2009, consideration was given to a report by the Director of Environment seeking the adoption of a new Scheme of Delegation in terms of the new Section 43A of the Town and Country Planning (Scotland) Act 1997, subject to approval of the scheme by Scottish Ministers.
- 6. The report provided details of the new hierarchy of developments that took effect from 6 April 2009 explaining that the Scheme of Delegation related to those applications within the "local development" category as set out in the Town and Country Planning (Hierarchy of Development) (Scotland) Regulations 2009, but would in future be determined by an "appointed officer". In the Council's case this would be either the Director of Environment or the Head of Roads, Planning and Transportation Service now designated the Head of Environment (Operations).
- 7. The report highlighted that historically appeals against planning decisions were dealt with by Scottish Ministers. However, following the introduction of the new planning provisions with came into effect on 3 August 2009 all appeals against decisions made in respect of local developments under delegated powers would be heard by a Local Review Body. The Local Review Body would also deal with cases where the appointed officer had failed to determine an application within two months from the date it was lodged.

NOTICE OF REVIEW – STATEMENT OF REASONS FOR REQUIRING THE REVIEW

- **8.** The applicant in submitting the review has stated the reasons for requiring the review of the determination of the application. A copy of the applicant's Notice of Review and Statement of Reasons is attached as Appendix 4.
- **9.** The applicant is entitled to state a preference for the procedure (or combination of procedures) to be followed by the Local Review Body in the determination of the review and has indicated that his stated preference is the assessment of the review documents only, with no further procedure.
- **10.** The Local Review Body is not bound to accede to the applicant's request as to how it will determine the review and will itself decide what procedure will be used in this regard.
- **11.** At the meeting of the Local Review Body on 10 August 2016, it was decided that the Local Review Body would carry out unaccompanied site inspections for every review case it received prior to the cases being given initial consideration at a meeting of the Local Review Body.
- **12.** However, due to the current restrictions associated with Covid-19, these site inspections are not taking place at the present time.

INFORMATION AVAILABLE TO ALLOW REVIEW OF APPLICATION

- **13.** Section 43B of the Planning etc (Scotland) Act 2006 restricts the ability of parties to introduce new material at the review stage. The Local Review Body is advised that the focus of the review should, therefore, be on the material which was before the officer who dealt with the application under the Scheme of Delegation.
- **14.** The information detailed below is appended to this report to assist the Local Review Body in carrying out the review of the decision taken by the Appointed Officer:-
 - (a) Application for planning permission including supporting information Appendix 1 (Pages 7 16);
 - (b) Report of Handling by the planning officer under the Scheme of Delegation Appendix 2 (Pages 17 26);
 - (c) Decision notice and reasons for refusal Appendix 3 (Pages 27 30); and
 - (e) A copy of the applicant's Notice of Review and Statement of Reasons including covering letter and examples of similar properties Appendix 4 (Pages 31 40).
- **15.** The applicant has also submitted the drawings listed below and these are attached as Appendix 5 (Pages 41 46).
 - (a) Plans and Elevations as Existing;
 - (b) Refused Location Plan and
 - (c) Refused Plans and Elevations as Proposed.
- **16.** The Local Review Body is advised that initial consultation responses and representations received if any, relating to the application will be listed in the planning officer's Report of Handling.
- **17.** All the documents referred to in this report can be viewed online on the Council's website at www.eastrenfrewshire.gov.uk.

RECOMMENDATIONS

- **18.** The Local Review Body is asked to:-
 - (a) consider whether it has sufficient information to allow it to proceed to determine the review without further procedure and, if so, that:-
 - (i) it proceeds to determine whether the decisions taken in respect of the application under review should be upheld, reversed or varied; and
 - (ii) in the event that the decision is reversed or varied, the reasons and the detailed conditions to be attached to the decision letter are agreed; or
 - (b) In the event that further procedure is required to allow it to determine the review, consider:-
 - (i) what further information is required, which parties are to be asked to provide the information and the date by which this is to be provided; and/or;

(ii) what procedure or combination of procedures are to be followed in determining the review.

Report Author: Sharon McIntyre

Director - Caroline Innes, Deputy Chief Executive


Sharon McIntyre, Committee Services Officer e-mail: sharon.mcintyre@eastrenfrewshire.gov.uk

Tel: 0141 577 3011

Date:- May 2021

APPENDIX 1

APPLICATION FORM





2 Spiersbridge Way Thornliebank G46 8NG Tel: 0141 577 3001 Email: planning@eastrenfrewshire.gov.uk

Applications cannot be validated until all the necessary documentation has been submitted and the required fee has been paid.

Thank you for completing this application form:

ONLINE REFERENCE

100351021-003

The online reference is the unique reference for your online form only. The Planning Authority will allocate an Application Number when your form is validated. Please quote this reference if you need to contact the planning Authority about this application.


Description of Proposal				
Please describe accurately the work proposed: * (Max 500 characters)				
Works include the enlargement of a single storey bungalow dwelling to create living space at first floor	level.			
Has the work already been started and/ or completed? *				
☑ No ☐ Yes - Started ☐ Yes - Completed				
Applicant or Agent Details				
Are you an applicant or an agent? * (An agent is an architect, consultant or someone else acting on behalf of the applicant in connection with this application)	Applicant Agent			

Applicant Details			
Please enter Applicant	details		
Title:	Mr	You must enter a Building Name or Number, or both: *	
Other Title:		Building Name:	
First Name: *	Jonathan	Building Number:	24
Last Name: *	Stevenson	Address 1 (Street): *	24 Laggan Road
Company/Organisation		Address 2:	
Telephone Number: *		Town/City: *	Glasgow
Extension Number:		Country: *	Scotland
Mobile Number:		Postcode: *	G77 6LS
Fax Number:			
Email Address: *			
Site Address	Details		
Planning Authority:	East Renfrewshire Council		
Full postal address of th	ne site (including postcode where available):	
Address 1:	24 LAGGAN ROAD		
Address 2:	NEWTON MEARNS		
Address 3:			
Address 4:			
Address 5:			
Town/City/Settlement:	GLASGOW		
Post Code:	G77 6LS		
Please identify/describe the location of the site or sites			
Northing	657044	Easting	253927

Pre-Applic	cation Discussion			
Have you discusse	ed your proposal with the planning authority? *	Yes 🗵 No		
Trees				
Are there any trees	s on or adjacent to the application site? *	☐ Yes ☒ No		
If yes, please mark any are to be cut b	c on your drawings any trees, known protected trees and their canopy spread close to the proack or felled.	oposal site and indicate if		
Access ar	nd Parking			
Are you proposing	a new or altered vehicle access to or from a public road? *	☐ Yes ☒ No		
	ribe and show on your drawings the position of any existing, altered or new access points, hake. You should also show existing footpaths and note if there will be any impact on these.	nighlighting the changes		
Planning	Service Employee/Elected Member Interest			
	the applicant's spouse/partner, either a member of staff within the planning service or an fithe planning authority? *	☐ Yes ☒ No		
Certificate	es and Notices			
	D NOTICE UNDER REGULATION 15 – TOWN AND COUNTRY PLANNING (DEVELOPME COTLAND) REGULATION 2013	ENT MANAGEMENT		
	ist be completed and submitted along with the application form. This is most usually Certificate C or Certificate E.	ate A, Form 1,		
Are you/the applica	Are you/the applicant the sole owner of ALL the land? *			
Is any of the land p	part of an agricultural holding? *	☐ Yes ☒ No		
Certificate	e Required			
The following Land	d Ownership Certificate is required to complete this section of the proposal:			
Certificate A				
Land O	wnership Certificate			
Certificate and Not Regulations 2013	tice under Regulation 15 of the Town and Country Planning (Development Management Pro	cedure) (Scotland)		
Certificate A				
I hereby certify tha	t –			
lessee under a lea	ner than myself/the applicant was an owner (Any person who, in respect of any part of the la se thereof of which not less than 7 years remain unexpired.) of any part of the land to which e period of 21 days ending with the date of the accompanying application.			
(2) - None of the la	and to which the application relates constitutes or forms part of an agricultural holding			
Signed:	Mr Jonathan Stevenson			
On behalf of:				
Date:	15/01/2021			
	☑ Please tick here to certify this Certificate. *			

Checklist – Application for Householder Application				
Please take a few moments to complete the following checklist in order to ensure that you have provided all the necessary information in support of your application. Failure to submit sufficient information with your application may result in your application being deemed invalid. The planning authority will not start processing your application until it is valid.				
a) Have you provided a writte	n description of the development to which it relates?. *	🛛 Yes 🗌 No		
	tal address of the land to which the development relates, or if the land in question cription of the location of the land? *	⊠ Yes □ No		
c) Have you provided the name applicant, the name and address	ne and address of the applicant and, where an agent is acting on behalf of the ess of that agent.? *	X Yes ☐ No		
	on plan sufficient to identify the land to which it relates showing the situation of the and in particular in relation to neighbouring land? * . This should have a north point scale.			
e) Have you provided a certifi	cate of ownership? *	🗵 Yes 🗌 No		
f) Have you provided the fee p	payable under the Fees Regulations? *	🛛 Yes 🗌 No		
g) Have you provided any oth	er plans as necessary? *	🛛 Yes 🗌 No		
Continued on the next page				
A copy of the other plans and (two must be selected). *	drawings or information necessary to describe the proposals			
You can attach these electron	nic documents later in the process.			
■ Existing and Proposed elements ■	levations.			
Existing and proposed flo	por plans.			
Cross sections.				
Site layout plan/Block pla	ans (including access).			
Roof plan.				
Photographs and/or phot	comontages.			
•	apple a tree survey or habitat survey may be needed. In some instances you about the structural condition of the existing house or outbuilding.	Yes X No		
A Supporting Statement – you may wish to provide additional background information or justification for your Proposal. This can be helpful and you should provide this in a single statement. This can be combined with a Design Statement if required. *				
You must submit a fee with yo Received by the planning auth	our application. Your application will not be able to be validated until the appropria hority.	te fee has been		
Declare – For He	ouseholder Application			
I, the applicant/agent certify the Plans/drawings and additional	nat this is an application for planning permission as described in this form and the l information.	accompanying		
Declaration Name:	Mr Jonathan Stevenson			
Declaration Date:	15/01/2021			

Payment Details Created: 15/01/2021 18:37



18th March 2021

BUILDING STANDARDS UNIT

FAO: Andrew Bennie

Dear Sirs,

PLANNING APPLICATION REF: 2021/0024/TP

PROPOSAL: Installation of dormer windows at front, sides and read of dwelling.

AT: 24 Laggan Road, Newton Mearns, East Renfrewshire, G77 6LS

Following your email of 17th March 2021, and our subsequent telephone conversation, regarding the above project, it is my understanding that there is some reservation on a final decision being made on our proposal.

From our discussion I understand that this is due to the 4no. dormers proposed in the scheme and whether this will have a detrimental impact on the surrounding area. We do not believe this to be the case as our proposal is in keeping with the external finishes of the existing dwelling as well as those of the surrounding neighbourhood. We would also like to put forward for your consideration examples of local properties which have had similar alterations previously approved.



Figure 1 – 30 Lauderdale Av (4no. Dormer)



Figure 2 – 16 & 18 Harvie Av (4 & 3 no Dormer)



Figure 3 – 10 Laggan Road (3no.Dormer)



Figure 4 – 60 & 62 Fruin Av (3no.Dormer + Exts)







Fig Figure 6 – 7,9,11 Fruin Av (3 & 4 no.Dormer + Ext)



Figure 7 – 4 Ford Rd (2 x 4 no.Dormer + Ext)



Figure 8 – 36, 34 Chaviot rd (3no.Dormer + Exts)



Figure 9 – Lauderdale Av (3no.Dormer+ Ext)



Figure 10 – 52 Paidmyre Rd (3no.Dormer)

We trust this meets your requirements and look forward to hearing from you in due course.


Yours faithfully

Mr J Stevenson

enclosure JS2020 ER CO/01

APPENDIX 2

REPORT OF HANDLING



REPORT OF HANDLING

Reference: 2021/0024/TP Date Registered: 18th January 2021

Application Type: Full Planning Permission This application is a Local Development

Ward: 2 -Newton Mearns North And Neilston

Co-ordinates: 253927/:657044

Applicant/Agent: Applicant: Agent:

Mr Jonathan Stevenson

24 Laggan Road Newton Mearns East Renfrewshire

G77 6LS

Proposal: Installation of dormer windows at the front, sides and rear

Location: 24 Laggan Road

Newton Mearns East Renfrewshire

G77 6LS

CONSULTATIONS/COMMENTS: None.

PUBLICITY: None.

SITE NOTICES: None.

SITE HISTORY:

REPRESENTATIONS: No representations have been received.

DEVELOPMENT PLAN & GOVERNMENT GUIDANCE: See Appendix 1

SUPPORTING REPORTS: A supporting statement was submitted which provided examples of other properties with multiple dormer windows.

ASSESSMENT:

The site is in an established residential area and contains a detached bungalow with a hip roof. Planning permission is sought for the installation of dormer windows at the front, sides and rear of the dwelling.

The proposal is required to be assessed against Policies D1 and D14 of the adopted Local Development Plan and Supplementary Planning Guidance on Householder Design (SPG). The proposal should not result in a significant loss of character to the dwelling or surrounding area. Dormer windows should not dominate the roof, be wholly contained within the roof slope and set below the roof ridge, and should be finished in materials to match the roof with a high proportion of glazing. The proposal must not have an adverse effect on the residential amenity of neighbouring properties by unreasonably restricting privacy.

The cheeks of the dormer windows would be finished in render and would not match the existing roof finish. Whilst this is contrary to policy, it is not considered that the render would significantly

detract from the appearance of the dwelling as it would match the existing elevations. Furthermore, the roofs of the dormer windows would be finished to match the roof of the dwelling.

The front and rear dormer windows would have ridgelines that would be marginally set down from that of the dwelling. It is considered that the set down is minimal and that this would give the appearance of the front and rear dormer windows having the same ridge height as the dwelling. It is considered that the gabled design of all four dormer windows, in combination with the ridge height of the front and rear dormer windows, would significantly increase the scale and massing of the dwelling. It is considered that this would result in a significant loss of character to the dwelling.

There are numerous examples of dormer windows on Laggan Road. These are generally modest in size and set comfortably within the roof slope. It is considered that the extent to which the proposal would increase the scale and massing of the dwelling would be significantly out of keeping with the established pattern of dormer windows in the area. As a result, it is considered that the proposal would have an adverse impact on the street scene to the detriment of its character.

It is not considered that the proposal would result in an adverse increase in overlooking due to the position and outlook of the dormer windows relative to neighbouring properties. It is therefore not considered that the proposal would result in a significant loss of residential amenity to neighbouring properties.

For the reasons set out above, it is considered that the proposal is contrary to the adopted Local Development Plan as it would result in a significant loss of character to the dwelling and surrounding area. The Proposed Local Development Plan 2 is a material consideration and with regard to this planning application, the relevant policies are considered to be D1 and D1.1. The aforementioned policies largely reflect the adopted Local Development Plan policies. Consequently, it is considered that the proposal is contrary to the relevant policies in the Proposed Local Development Plan.

The supporting statement provides examples of properties with multiple dormer windows. Many of the examples are modest in size and are not as dominant as the proposed dormer windows would be. In any case, only two of the examples (16 & 18 Harvey Avenue and 10 Laggan Road) are in the vicinity of the application site and neither bear a close resemblance to the proposal in terms of scale or design.

It is considered that the proposal is unacceptable in policy terms and that there are no material considerations that outweigh the adopted Local Development Plan.

RECOMMENDATION: Refuse

PLANNING OBLIGATIONS: None.

REASON(S):

- 1. The proposal is contrary to Policy D1 of the adopted East Renfrewshire Local Development Plan as it would significantly increase the scale and massing of the dwelling to the detriment of the character of the area.
- The proposal is contrary to Policy D14 of the adopted East Renfrewshire Local Development Plan as it would significantly increase the scale and massing of the dwelling to the detriment of its existing character.

 The proposal is contrary to the Supplementary Planning Guidance on Householder Design as the dormer windows would dominate the roof due to their ridge height and design. As a result, the proposal would result in a significant loss of character to the dwelling and surrounding area.

ADDITIONAL NOTES: None.

ADDED VALUE: None

BACKGROUND PAPERS:

Further information on background papers can be obtained from Mr David Haney on 0141 577 3861.

Ref. No.: 2021/0024/TP

(DAHA)

DATE: 25th March 2021

DIRECTOR OF ENVIRONMENT

Report finalised 25/03/2021 (AC2)

Reference: 2021/0024/TP - Appendix 1

DEVELOPMENT PLAN:

Adopted East Renfrewshire Local Development Plan

Policy D1

Detailed Guidance for all Development

Proposals for development should be well designed, sympathetic to the local area and demonstrate that the following criteria have been considered, and, where appropriate, met. In some cases, where the criteria have not been met, a written justification will be required to assist with assessment.

- 1. The development should not result in a significant loss of character or amenity to the surrounding area;
- The proposal should be of a size, scale, massing and density that is in keeping with the buildings in the locality and should respect local architecture, building form, design, and materials;
- 3. The amenity of neighbouring properties should not be adversely affected by unreasonably restricting their sunlight or privacy. Additional guidance on this issue is available in the Daylight and Sunlight Design Guide Supplementary Planning Guidance;
- 4. The development should not impact adversely on landscape character or the green network, involve a significant loss of trees or other important landscape, greenspace or biodiversity features;
- 5. Developments should incorporate green infrastructure including access, landscaping, greenspace, water management and Sustainable Urban Drainage Systems at the outset of the design process. Where appropriate, new tree or shrub planting should be incorporated using native species. The physical area of any development covered

- by impermeable surfaces should be kept to a minimum to assist with flood risk management. Further guidance is contained within the Green Network and Environmental Management Supplementary Planning Guidance;
- 6. Development should create safe and secure environments that reduce the scope for anti-social behaviour and fear of crime;
- 7. Developments must be designed to meet disability needs and include provision for disabled access within public areas;
- 8. The Council will not accept 'backland' development, that is, development without a road frontage;
- 9. Parking and access requirements of the Council should be met in all development and appropriate mitigation measures should be introduced to minimise the impact of new development. Development should take account of the principles set out in 'Designing Streets':
- 10. Development should minimise the extent of light pollution caused by street and communal lighting and any floodlighting associated with the development;
- 11. Developments should include provision for the recycling, storage, collection and composting of waste materials;
- 12. Where possible, all waste material arising from construction of the development should be retained on-site for use as part of the new development;
- 13. Where applicable, new development should take into account the legacy of former mining activity;
- 14. Development should enhance the opportunity for and access to sustainable transportation, including provision for bus infrastructure, and particularly walking and cycle opportunities including cycle parking and provision of facilities such as showers/lockers, all where appropriate. The Council will not support development on railways solums or other development that would remove opportunities to enhance pedestrian and cycle access unless mitigation measures have been demonstrated;
- 15. The Council requires the submission of a design statement for national and major developments. Design statements must also be submitted in cases where a local development relates to a site within a conservation area or Category A listed building in line with Planning Advice Note 68: Design Statements.
- 16. Where applicable, developers should explore opportunities for the provision of digital infrastructure to new homes and business premises as an integral part of development.

Policy D14

Extensions to Existing Buildings and Erection of Outbuildings and Garages Any extensions must complement the existing character of the property, particularly in terms of style, form and materials.

The size, scale and height of any development must be appropriate to the existing building. In most circumstances, pitched roofs utilising slates or tiles to match the existing house will be the appropriate roof type. Alternatives, such as flat roofs or green roofs, will be considered on a site specific basis.

Side extensions should not create an unbroken or terraced appearance.

The development should avoid over-development of the site by major loss of existing garden space.

Dormer windows should not in general dominate the existing roof, nor rise above or break the existing ridgeline or hip of the roof, and should be finished in materials to match existing roof finishes.

The above are broad requirements and these are further defined in the Householder Design Guide Supplementary Planning Guidance.

Proposed Local Development Plan 2

Policy D1

Placemaking and Design

Proposals for development within the urban and rural areas should be well designed, sympathetic to the local area and demonstrate that the following criteria have been considered, and, where appropriate, met. Proposals will be assessed against the 6 qualities of a successful place as outlined in SPP, Designing Streets and the Placemaking and Design Supplementary Guidance.

- 1. The development should not result in a significant loss of character or amenity to the surrounding area;
- 2. The proposal should be appropriate to its location, be high quality and of a size, scale, height, massing and density that is in keeping with the buildings in the locality or appropriate to the existing building and should respect local architecture, building form and design;
- 3. Respect existing building lines and heights of the locality;
- 4. Create a well-defined structure of streets, public spaces and buildings;
- 5. Ensure the use of high quality sustainable and durable materials, colours and finishes that complement existing development and buildings in the locality;
- 6. Respond to and complement site topography and not impact adversely upon the green belt and landscape character, green networks, features of historic interest, landmarks, vistas,skylines and key gateways. Existing buildings and natural features of suitable quality, should be retained and sensitively integrated into proposals including greenspace, trees and hedgerows;
- 7. Boundary treatment and landscaping should create a distinctive edge and gateway to the development and reflect local character;
- 8. Promote permeable and legible places through a clear sustainable movement hierarchy favouring walking, then cycling, public transport, then the private car as forms of movement;
- Demonstrate connectivity through the site and to surrounding spaces via a network of safe, direct, attractive and coherent walking and cycling routes. These must be suitable for all age groups, and levels of agility and mobility to allow for ease of movement from place to place;
- 10. Demonstrate that safe and functional pedestrian, cycle and vehicular access, and parking facilities and infrastructure, including for disabled and visitor parking, is provided in accordance with the Council's Roads Development Guide. Where appropriate, proposals will be required to provide secure and accessible shelters, lockers, showers and seating and be designed to meet the needs of all users. Cycle parking and facilities should be located in close proximity to the entrances of all buildings to provide convenience and

choice for users;

- 11. Incorporate integrated and enhance existing green infrastructure assets, such as landscaping,trees and greenspace, water management and SUDs including access and prioritise links to the wider green network as an integral part of the design process from the outset, in accordance with Policies D4 D6. New green infrastructure must be designed to protect and enhance the habitat and biodiversity of the area and demonstrate a net gain;
- 12. There will be a general presumption against all proposals that involve landraising. Where there is a justifiable reason for landraising, proposals must have regard to the scale and visual impact of the resultant changes to the local landscape and amenity. Proposals that adversely impact upon the visual and physical connections through the site and to the surrounding areas will be resisted;
- 13. Backland development should be avoided;
- 14. Provide safe, secure and welcoming places with buildings and spaces, including open spaces, play areas and landscaping, designed and positioned to reduce the scope for anti-social behaviour and fear of crime, improve natural surveillance, passive overlooking, security and street activity;
- 15. The amenity of residents, occupants and users of neighbouring existing and new buildings and spaces should not be adversely affected by unreasonably restricting their sunlight or privacy. Additional guidance on this issue is available in the Daylight and Sunlight Design Guide Supplementary Guidance;
- 16. Development should minimise the extent of light pollution caused by street and communal lighting and any floodlighting associated with the proposal;
- 17. The amenity of residents, occupants and users of neighbouring existing and new buildings and spaces should not be adversely affected by noise, dust, pollution and smell or poor air quality;
- 18. Ensure buildings and spaces are future proof designed to be easily adaptable and flexible to respond to changing social, environmental, technological, digital and economic conditions;
- 19. Incorporate provision for the recycling, storage, collection and composting of waste materials; and
- 20. Incorporate the use of sustainable design and construction methods and materials in the layout and design to support a low carbon economy.

Proposals must meet the requirements of any development brief prepared by the Council for an allocated site.

Further detailed guidance and information will be set out in the Placemaking and Design Supplementary Guidance, Householder Design Supplementary Guidance and the Daylight and Sunlight Design Supplementary Guidance.

Policy D1.1

Extensions and Alterations to Existing Buildings for Residential Purposes Proposals will be assessed against the following criteria:


- 1. The development should not result in a significant loss of character or amenity to the surrounding area;
- 2. Should complement the scale and character of the existing building, neighbouring

- properties and their setting, particularly in terms of style, form and materials;
- 3. The size, scale and height of any development must be appropriate to and not adversely impact or dominate the existing building;
- 4. Should not create an unbroken or terraced appearance;
- 5. Where additional bedrooms are proposed or a garage/driveway is being converted to another use other than for the parking of a vehicle, proposals will be required to provide parking in accordance with the Council's Roads Development Guide; and
- 6. Should avoid over-development of the site by major loss of existing front and rear garden space. No more than 50% of the rear garden should be occupied by the development.

Further detailed information and guidance will be set out in the Householder Design Guide Supplementary Guidance.


GOVERNMENT GUIDANCE:

Given the size and scale of the development it is not considered that government guidance is a relevant material consideration.



APPENDIX 3

DECISION NOTICE AND REASONS FOR REFUSAL



TOWN AND COUNTRY PLANNING (SCOTLAND) ACT 1997 (AS AMENDED BY THE PLANNING ETC (SCOTLAND) ACT 2006) TOWN AND COUNTRY PLANNING (DEVELOPMENT MANAGEMENT PROCEDURE) (SCOTLAND) REGULATIONS 2013

REFUSAL OF PLANNING PERMISSION

Ref. No. 2021/0024/TP

Applicant: Agent:

Mr Jonathan Stevenson 24 Laggan Road Newton Mearns East Renfrewshire G77 6LS

With reference to your application which was registered on 18th January 2021 for planning permission under the abovementioned Act and Regulations for the following development, viz:-

Installation of dormer windows at the front, sides and rear

at: 24 Laggan Road Newton Mearns East Renfrewshire G77 6LS

the Council in exercise of their powers under the abovementioned Act and Regulations hereby refuse planning permission for the said development.

The reason(s) for the Council's decision are:-

- 1: The proposal is contrary to Policy D1 of the adopted East Renfrewshire Local Development Plan as it would significantly increase the scale and massing of the dwelling to the detriment of the character of the area.
- 2. The proposal is contrary to Policy D14 of the adopted East Renfrewshire Local Development Plan as it would significantly increase the scale and massing of the dwelling to the detriment of its existing character.
- The proposal is contrary to the Supplementary Planning Guidance on Householder Design 3. as the dormer windows would dominate the roof due to their ridge height and design. As a result, the proposal would result in a significant loss of character to the dwelling and surrounding area.

12th April 2021 Dated



Director of Environment East Renfrewshire Council Spiersbridge Way, Spiersbridge Business Park, Thornliebank. G46 8NG

Tel. No. 0141 577 3001

The following drawings/plans have been refused

Plan Description	Drawing Number	Drawing Version	Date on Plan
Location Plan	JS2020 01	West of the second seco	
Plans Proposed	JS2020 10		

GUIDANCE NOTE FOR REFUSAL OF LOCAL DEVELOPMENTS DETERMINED UNDER DELEGATED POWERS

REVIEW BY EAST RENFREWSHIRE COUNCIL'S LOCAL REVIEW BODY

- 1. If the applicant is aggrieved by a decision to refuse permission (or by an approval subject to conditions), the applicant may require the planning authority to review the case under section 43A of the Town and Country Planning (Scotland) Act 1997 within three months from the date of this notice. A Notice of Review can be submitted online at www.eplanning.scotland.gov.uk. Please note that beyond the content of the appeal or review forms, you cannot normally raise new matters in support of an appeal or review, unless you can demonstrate that the matter could not have been raised before, or that its not being raised before is a consequence of exceptional circumstances. Following submission of the notice, you will receive an acknowledgement letter informing you of the date of the Local Review Body meeting or whether further information is required.
- 2. If permission to develop land is refused or granted subject to conditions and the owner of the land claims that the land has become incapable of reasonably beneficial use in its existing state and cannot be rendered capable of reasonably beneficial use by the carrying out of any development which has been or would be permitted, the owner of the land may serve on the planning authority a purchase notice requiring the purchase of the owner of the land's interest in the land in accordance with Part 5 of the Town and Country Planning (Scotland) Act 1997.


CONTACT DETAILS

East Renfrewshire Council
Development Management Service
2 Spiersbridge Way,
Spiersbridge Business Park,
Thornliebank,
G46 8NG

General Inquiry lines 0141 577 3895 or 0141 577 3878 Email planning@eastrenfrewshire.gov.uk

APPENDIX 4

NOTICE OF REVIEW AND STATEMENT OF REASONS





2 Spiersbridge Way Thornliebank G46 8NG Tel: 0141 577 3001 Email: planning@eastrenfrewshire.gov.uk

Applications cannot be validated until all the necessary documentation has been submitted and the required fee has been paid.

Thank you for completing this application form:

ONLINE REFERENCE 100351

100351021-005

The online reference is the unique reference for your online form only. The Planning Authority will allocate an Application Number when your form is validated. Please quote this reference if you need to contact the planning Authority about this application.

, , , , , , , , , , , , , , , , , , , ,				
Applicant or Agent Details				
Are you an applicant or an agent? * (An agent is an architect, consultant or someone else acting on behalf of the applicant in connection with this application)				
Applicant Details				
Please enter Applicant de	tails			
Title:	Mr	You must enter a Bui	Iding Name or Number, or both: *	
Other Title:		Building Name:		
First Name: *	Jonathan	Building Number:	24	
Last Name: *	Stevenson	Address 1 (Street): *	24 Laggan Road	
Company/Organisation		Address 2:		
Telephone Number: *		Town/City: *	Glasgow	
Extension Number:		Country: *	Scotland	
Mobile Number:		Postcode: *	G77 6LS	
Fax Number:				
Email Address: *				

Site Address D)etails		
Planning Authority:	East Renfrewshire Council		
Full postal address of the si	ite (including postcode where availabl	e):	_
Address 1:	24 LAGGAN ROAD		
Address 2:	NEWTON MEARNS		
Address 3:			
Address 4:			
Address 5:			
Town/City/Settlement:	GLASGOW		
Post Code:	G77 6LS		
Please identify/describe the location of the site or sites Northing 657044 Easting 253927			
Description of Proposal			
Please provide a description of your proposal to which your review relates. The description should be the same as given in the application form, or as amended with the agreement of the planning authority: * (Max 500 characters)			
Installation of four dormer windows			
Type of Application			
What type of application did you submit to the planning authority? *			
Application for planning permission (including householder application but excluding application to work minerals). Application for planning permission in principle. Further application. Application for approval of matters specified in conditions.			

What does your review relate to? *				
Refusal Notice.				
Grant of permission with Conditions imposed.				
No decision reached within the prescribed period (two months after validation date or an	y agreed extension) – d	leemed refusa	al.	
Statement of reasons for seeking review				
	You must state in full, why you are a seeking a review of the planning authority's decision (or failure to make a decision). Your statement must set out all matters you consider require to be taken into account in determining your review. If necessary this can be provided as a separate document in the 'Supporting Documents' section: * (Max 500 characters)			
Note: you are unlikely to have a further opportunity to add to your statement of appeal at a la all of the information you want the decision-maker to take into account.	ter date, so it is essentia	al that you pro	oduce	
You should not however raise any new matter which was not before the planning authority at the time expiry of the period of determination), unless you can demonstrate that the new mat time or that it not being raised before that time is a consequence of exceptional circumstance.	ter could not have been			
Please refer to supportive documentation.				
Have you raised any matters which were not before the appointed officer at the time the Determination on your application was made? *		Yes 🗵 No		
If yes, you should explain in the box below, why you are raising the new matter, why it was n your application was determined and why you consider it should be considered in your review			efore	
		7000		
Please provide a list of all supporting documents, materials and evidence which you wish to a to rely on in support of your review. You can attach these documents electronically later in the	submit with your notice of e process: * (Max 500 c	of review and haracters)	intend	
Document 1 - reason for seeking review. Document 2 - existing examples of similar works	within the immediate are	ea.		
Application Details				
Please provide the application reference no. given to you by your planning authority for your previous application.	2021/0024/TP			
	2021/0024/TP 15/01/2021			
authority for your previous application.				

Review Procedu	ure		
The Local Review Body will decide on the procedure to be used to determine your review and may at any time during the review process require that further information or representations be made to enable them to determine the review. Further information may be required by one or a combination of procedures, such as: written submissions; the holding of one or more hearing sessions and/or inspecting the land which is the subject of the review case.			
Can this review continue to a conclusion, in your opinion, based on a review of the relevant information provided by yourself and other parties only, without any further procedures? For example, written submission, hearing session, site inspection. * Yes \sum No			
In the event that the Local Re	eview Body appointed to consider your application decides to inspect th	ne site, in your opinion:	
Can the site be clearly seen f	from a road or public land? *	✓ Yes □ No	
Is it possible for the site to be	accessed safely and without barriers to entry? *	🛚 Yes 🗌 No	
Checklist – App	olication for Notice of Review		
	g checklist to make sure you have provided all the necessary informati may result in your appeal being deemed invalid.	on in support of your appeal. Failure	
Have you provided the name	and address of the applicant?. *	X Yes No	
Have you provided the date a review? *	and reference number of the application which is the subject of this	⊠ Yes □ No	
	n behalf of the applicant, have you provided details of your name hether any notice or correspondence required in connection with the or the applicant? *	☐ Yes ☐ No ☒ N/A	
and the state of t	ent setting out your reasons for requiring a review and by what procedures) you wish the review to be conducted? *	⊠ Yes □ No	
Note: You must state, in full, why you are seeking a review on your application. Your statement must set out all matters you consider require to be taken into account in determining your review. You may not have a further opportunity to add to your statement of review at a later date. It is therefore essential that you submit with your notice of review, all necessary information and evidence that you rely on and wish the Local Review Body to consider as part of your review.			
	ocuments, material and evidence which you intend to rely on sich are now the subject of this review *	🗵 Yes 🗌 No	
Note: Where the review relates to a further application e.g. renewal of planning permission or modification, variation or removal of a planning condition or where it relates to an application for approval of matters specified in conditions, it is advisable to provide the application reference number, approved plans and decision notice (if any) from the earlier consent.			
Declare - Notice	e of Review		
I/We the applicant/agent certify that this is an application for review on the grounds stated.			
Declaration Name:	Mr Jonathan Stevenson		
Declaration Date:	06/05/2021		

4th May 2021

Dear Sirs,

PLANNING APPLICATION REF: 2021/0024/TP

PROPOSAL: Installation of dormer windows at front, sides and rear of dwelling.

AT: 24 Laggan Road, Newton Mearns, East Renfrewshire, G77 6LS

Following the refusal notice of the 12th April, I now seek a local review by the planning authority.

Our home is one of the very few dwellings in the area which has not converted the loft space and I would draw your attention to the supportive document illustrating various examples within the immediate surrounding area where similar works have been carried.


The refusal notice indicated that the addition of 4 no. dormers to our home would *increase* the scale and massing of the dwelling to the detriment of character of the area but I would draw your attention figure 7 and 8 which not only shows the same style of dormer we have proposed but also two-storey extensions plus domers. These two homes take away the character of the dwelling much more that the proposal we have submitted.

The refusal notice also states that; The dormer windows would dominate the roof due to the ridge height and design. As a result, the proposal would result in a significant loss of character to the dwelling and surrounding area. We would again point to the examples provided in the immediate area as evidence that similar work has been carried out and does not affect the character of these homes. We have proposed finishes that are in keeping with the style of our home and thus do not feel that refusal is warranted.

We trust this meets with your requirements and look forward to hearing from you in due course.

Yours faithfully

Mr J Stevenson Enclosure JS2020 ER CO/02



18th March 2021

BUILDING STANDARDS UNIT

FAO: Andrew Bennie

Dear Sirs,

PLANNING APPLICATION REF: 2021/0024/TP

PROPOSAL: Installation of dormer windows at front, sides and read of dwelling.

AT: 24 Laggan Road, Newton Mearns, East Renfrewshire, G77 6LS

Following your email of 17th March 2021, and our subsequent telephone conversation, regarding the above project, it is my understanding that there is some reservation on a final decision being made on our proposal.

From our discussion I understand that this is due to the 4no. dormers proposed in the scheme and whether this will have a detrimental impact on the surrounding area. We do not believe this to be the case as our proposal is in keeping with the external finishes of the existing dwelling as well as those of the surrounding neighbourhood. We would also like to put forward for your consideration examples of local properties which have had similar alterations previously approved.



Figure 1 – 30 Lauderdale Av (4no. Dormer)



Figure 2 – 16 & 18 Harvie Av (4 & 3 no Dormer)



Figure 3 – 10 Laggan Road (3no.Dormer)



Figure 4 – 60 & 62 Fruin Av (3no.Dormer + Exts)







Fig Figure 6 – 7,9,11 Fruin Av (3 & 4 no.Dormer + Ext)



Figure 7 – 4 Ford Rd (2 x 4 no.Dormer + Ext)



Figure 8 – 36, 34 Chaviot rd (3no.Dormer + Exts)



Figure 9 – Lauderdale Av (3no.Dormer+ Ext)



Figure 10 – 52 Paidmyre Rd (3no.Dormer)

We trust this meets your requirements and look forward to hearing from you in due course.


Yours faithfully

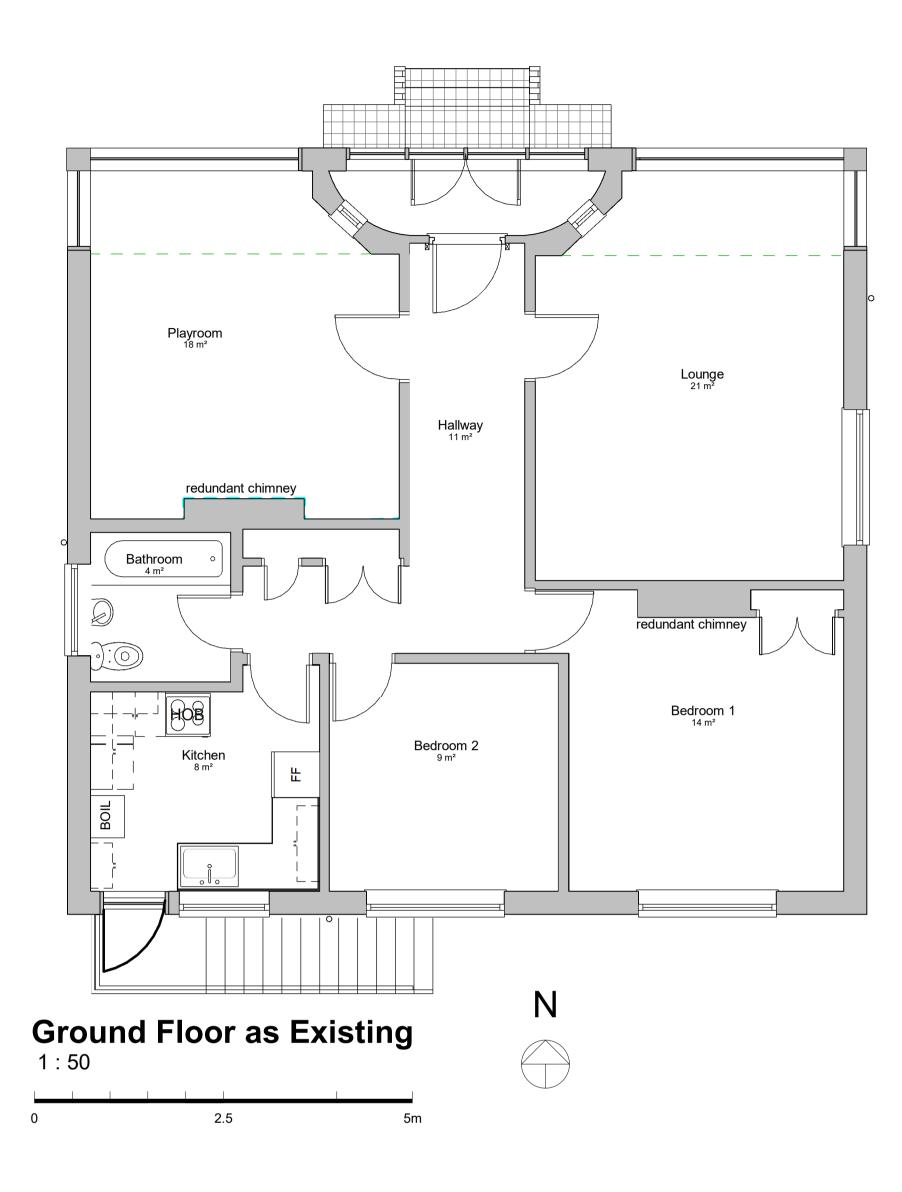
Mr J Stevenson

enclosure JS2020 ER CO/01

APPENDIX 5

PLANS/PHOTOGRAPHS/DRAWINGS







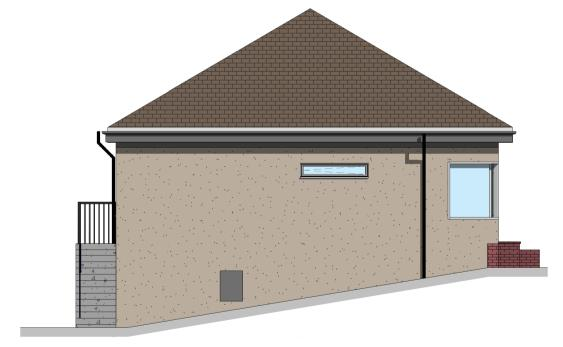
3D as Existing



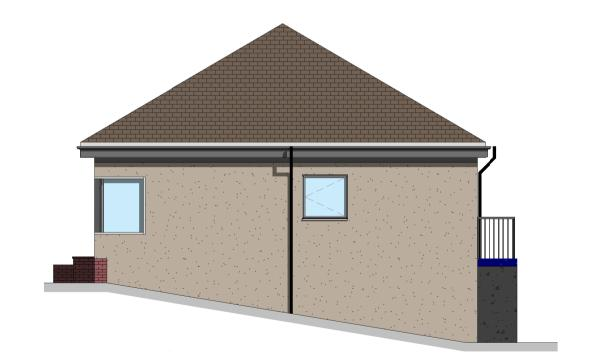
North Elevation as Existing
1:100



South Elevation as Existing



East Elevation as Existing



West Elevation as Existing

Project
Ground Floor Alterations & Loft
Conversion
24 Laggan Road
Mr & Mrs Stevenson
Drawing Title
Plan & Elevations as Existing

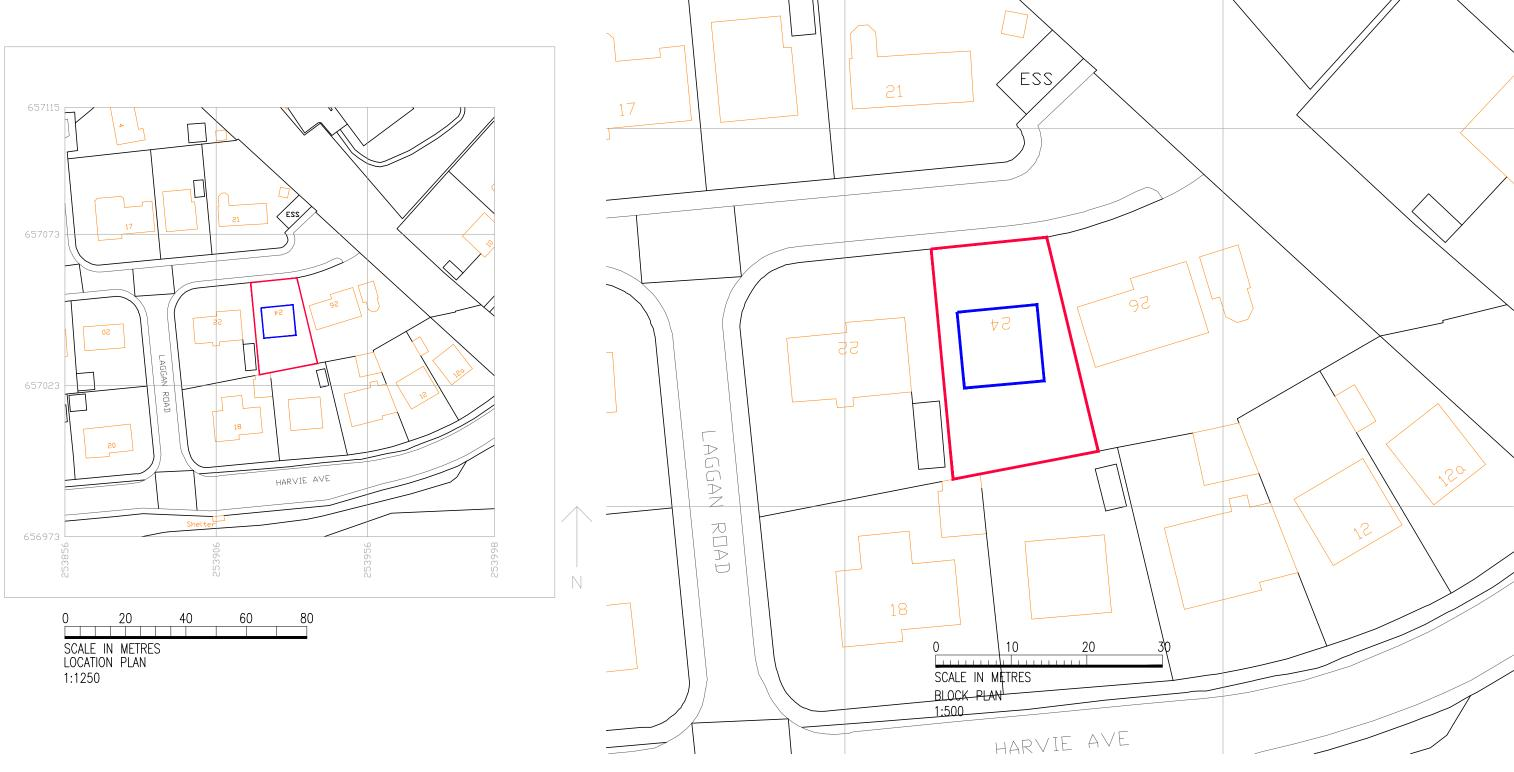
Drawing No.

Drawing No.

Drawing No.

Rev

Drawing Road
01/08/20
As indicated



Produced on 08 January 2021 from the Ordnance Survey National Geographic Database and incorporating surveyed revision available at this date. This map shows the area bounded by 253856,656973 253856,657115 253998,657115 253998,656973 Reproduction in whole or part is prohibited without the prior permission of Ordnance Survey. Crown copyright 2021. Supplied by copla ltd trading as UKPlanningMaps.com a licensed Ordnance Survey partner (100054135). Data licenced for 1 year, expiring 08 January 2022. Unique plan reference: v2c/555744/752646

Rev Date Description

Project Ground Floor Alterations & Loft Conversion 24 Laggan Road Mr & Mrs Stevenson **Drawing Title** Location and Bock Plan Drawing No. JS2020 01

Scale @ A3

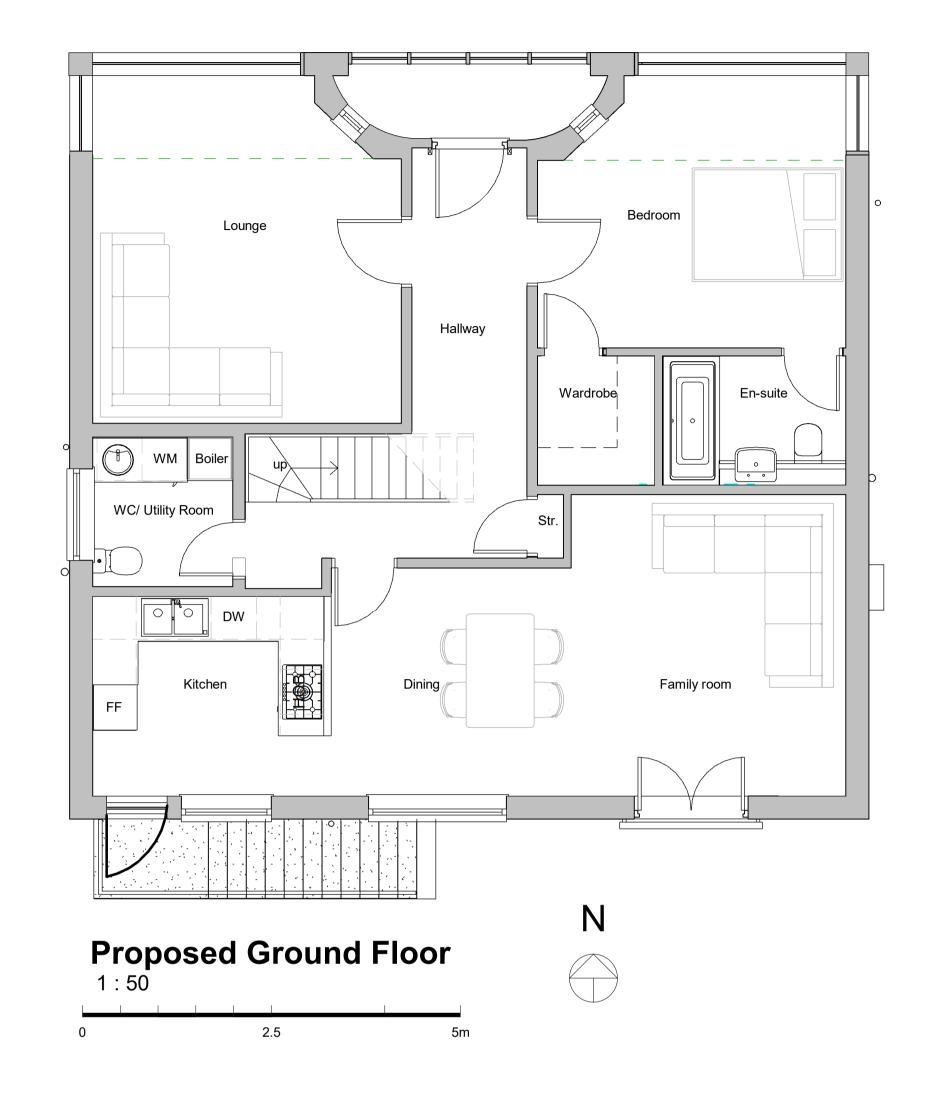
Rev

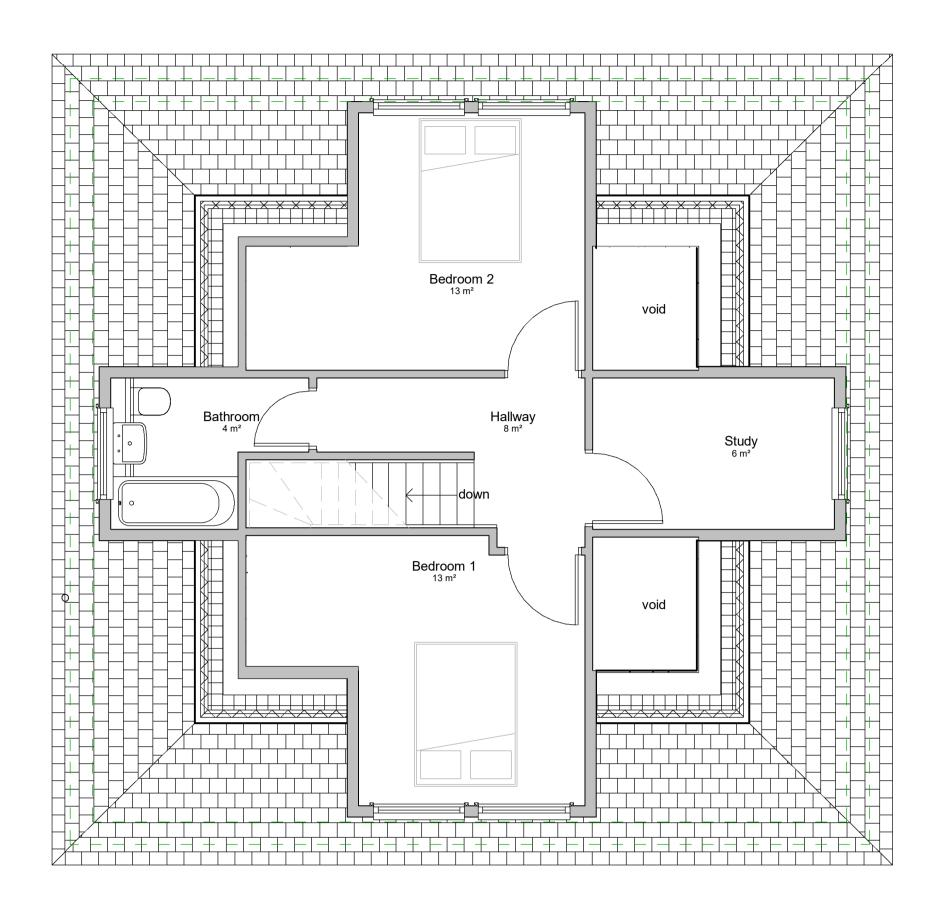
Drawn Checked

Author

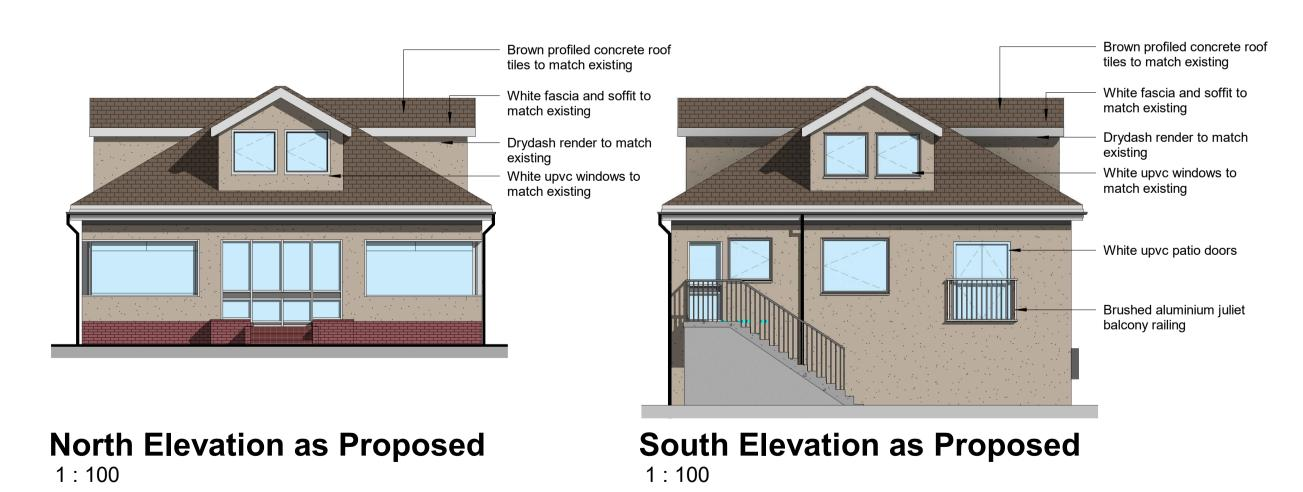
Date

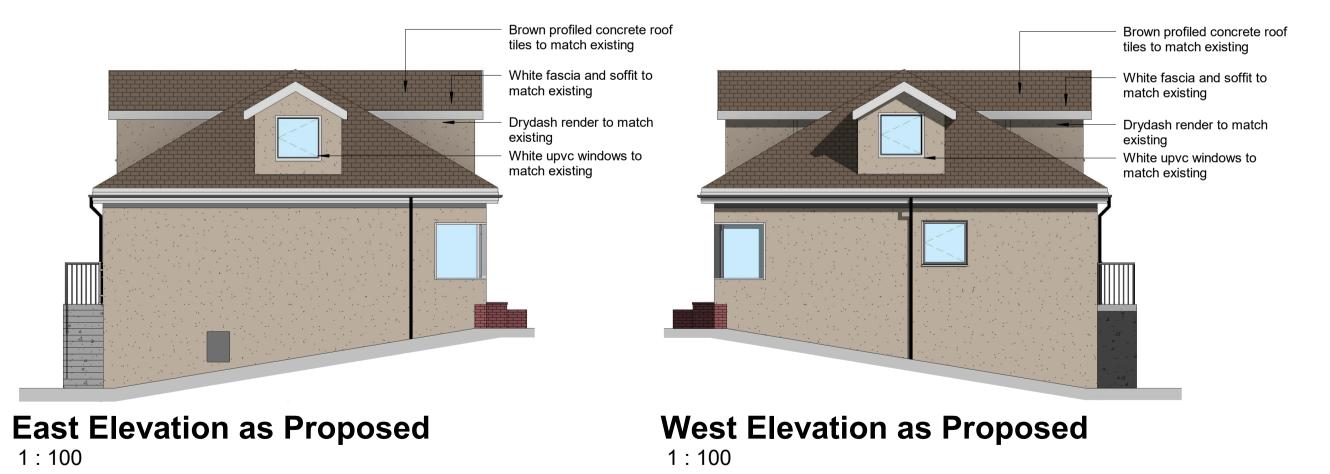
01/08/21





Proposed First Floor 1:50





Project Drawn Checked
Ground Floor Alterations & Loft
Conversion Date
24 Laggan Road
Mr & Mrs Stevenson
Drawing Title Scale @ A1
Plan & Elevations as Proposed As indicated

Drawing No. Rev

J\$2020 10

